
APPENDIX A


Historical Aerial Photographs

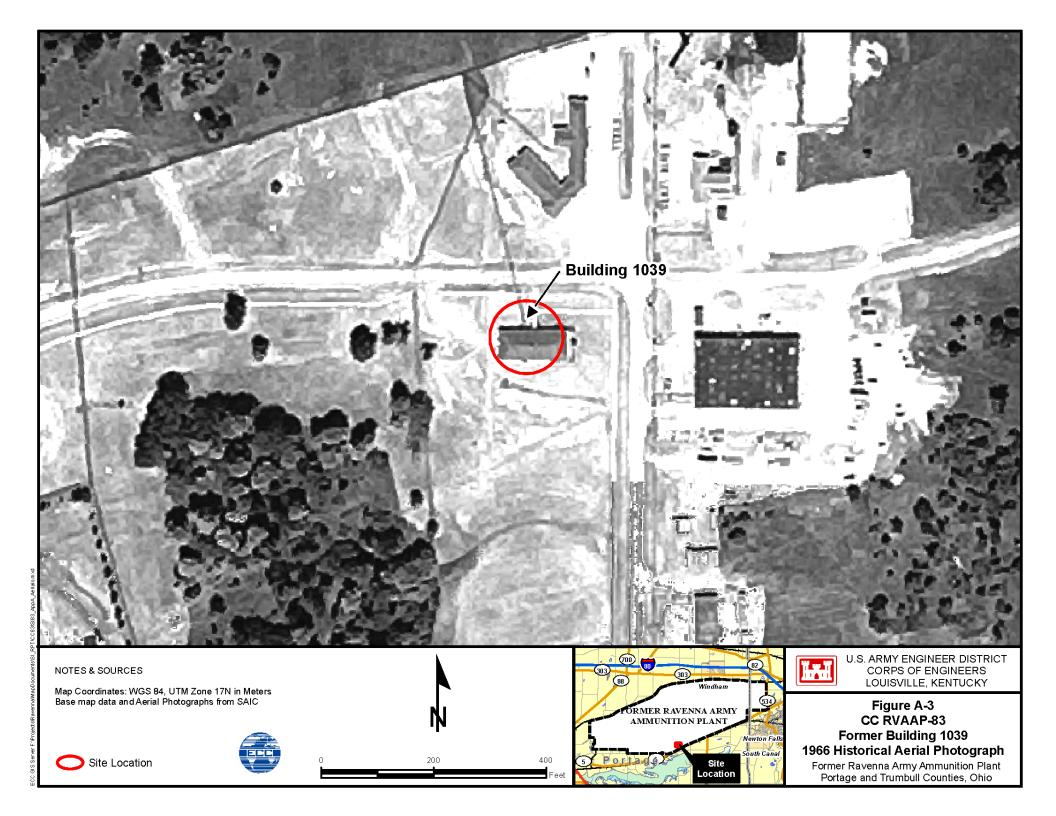





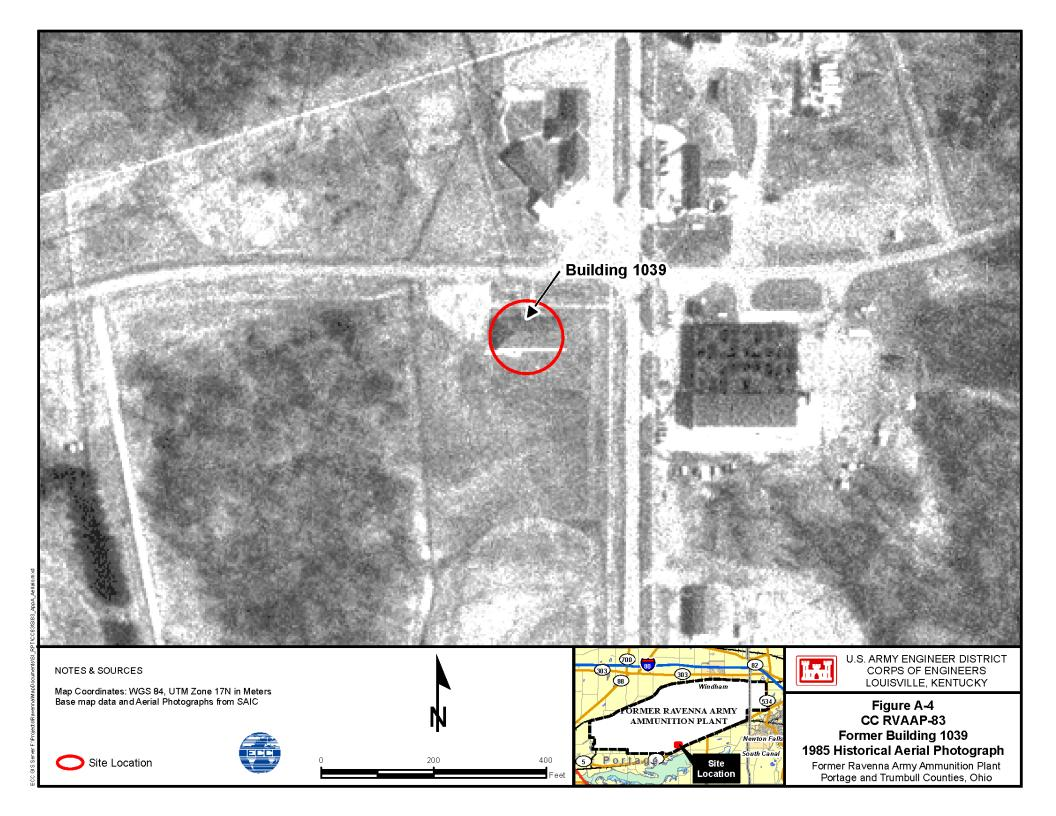





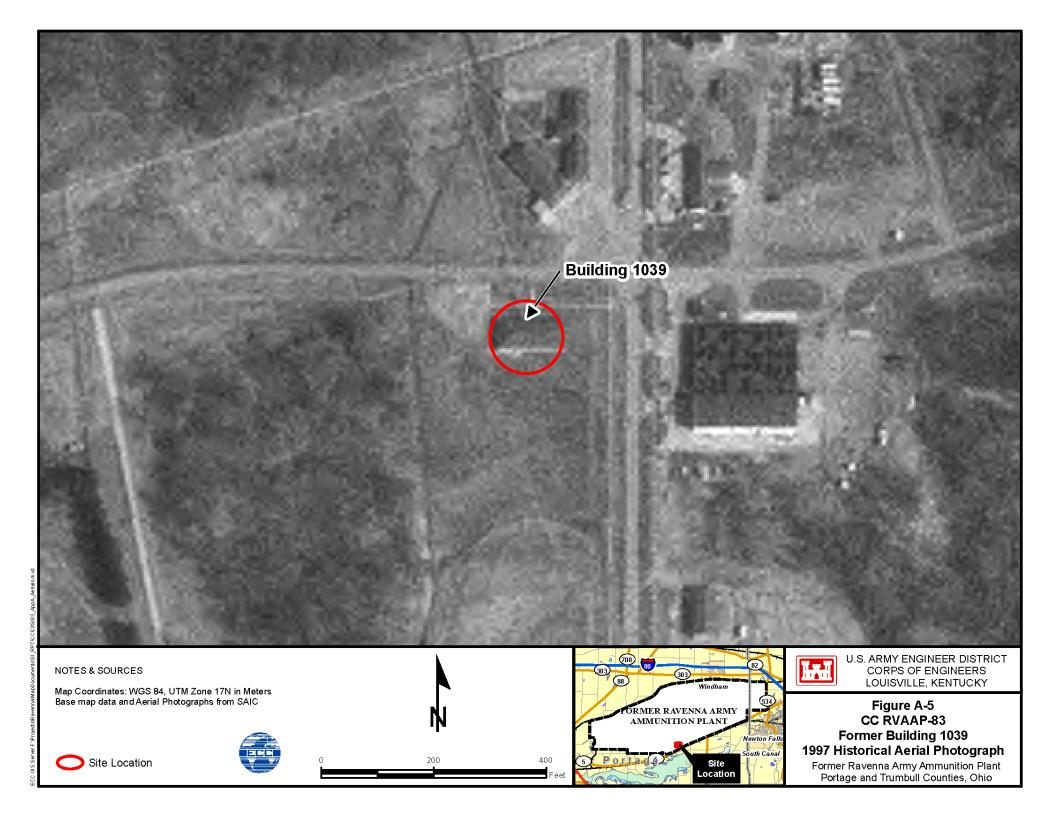

















Map Coordinates: WGS 84, UTM Zone 17N in Meters Base map data and Aerial Photographs from SAIC





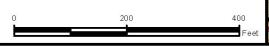




Figure A-6 CC RVAAP-83 Former Building 1039 2009 Historical Aerial Photograph

Former Ravenna Army Ammunition Plant Portage and Trumbull Counties, Ohio

